

Implementation of the NM Water Data Initiative

Stacy Timmons

Associate Director, Hydrogeology Programs NM Bureau of Geology and Mineral Resources



Water Data Act (NMSA 1978, § 72-4B)

- Enacted in 2019, from House Bill 651
- NM agencies will <u>share</u>, <u>integrate</u>, and <u>manage</u> our water data
 - Bureau of Geology & Mineral Resources (convener)
 - Interstate Stream Commission
 - Office of State Engineer
 - Environment Department
 - Energy, Minerals & Natural Resources

Let's make finding water data SIMPLE.



Growing support and building connections

- Legislative annual funding \$110,000 at NM Tech / NMBGMR
- Philanthropic contributions of \$25,000 from Healy Foundation
- NM becomes a Pilot with Internet of Water project at Duke University
- New! Leveraging state funding for additional \$300,000 in federal funds under new US BOR WaterSMART grant (data project in Lower Pecos River region)



Recently completed: Plan for Implementation



Water Data Initiative: Plan for Implementation of the Water Data Act

The New Mexico Water Data Initiative will improve water management and planning by making basic, essential data interoperable, as it is shared openly from state agencies, as well as other data providers who choose to participate. Information and tools can be developed from the data to support data-driven decisions and planning.

April 1, 2020

Prepared by the New Mexico Bureau of Geology and Mineral Resources in collaboration with our partners

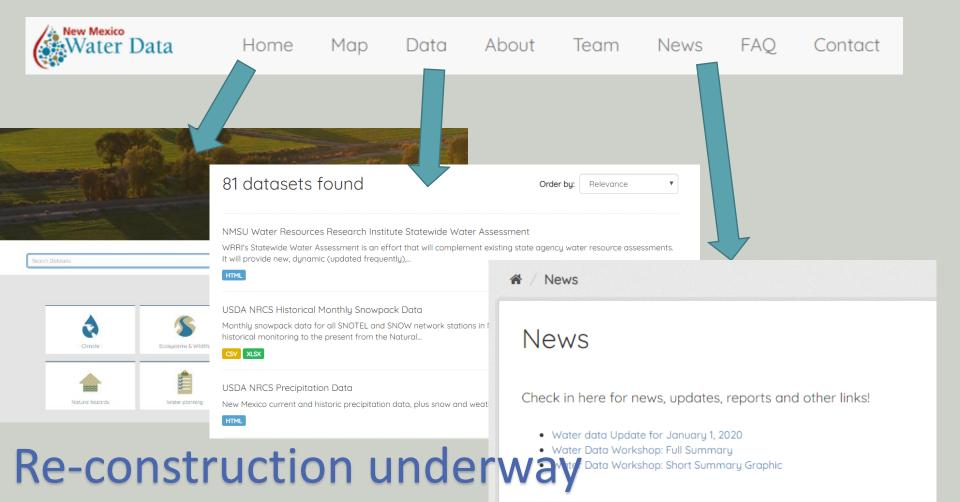
Point of Contact Stacy Timmons

GOALS

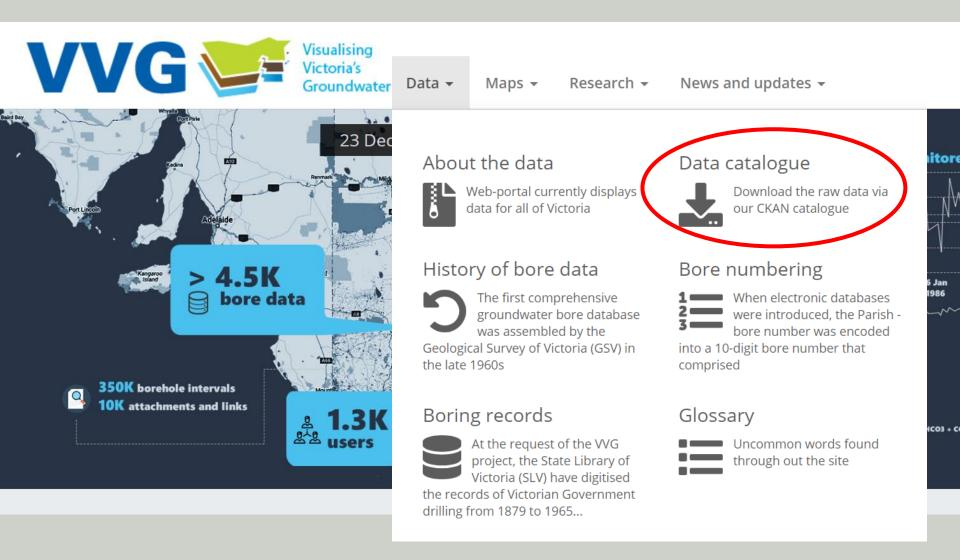
- 1. Provide IT support to improve data sharing
- 2. Develop robust IT and data infrastructure plan
- 3. Refine data standards
- 4. Continue stakeholder engagement opportunties

NEWMEXICOWATERDATA.ORG

Inventory of data and information sources now linked online
Launched initial Water Data Service – CKAN as our data catalog



Example website: https://www.vvg.org.au/



General plan for data sharing

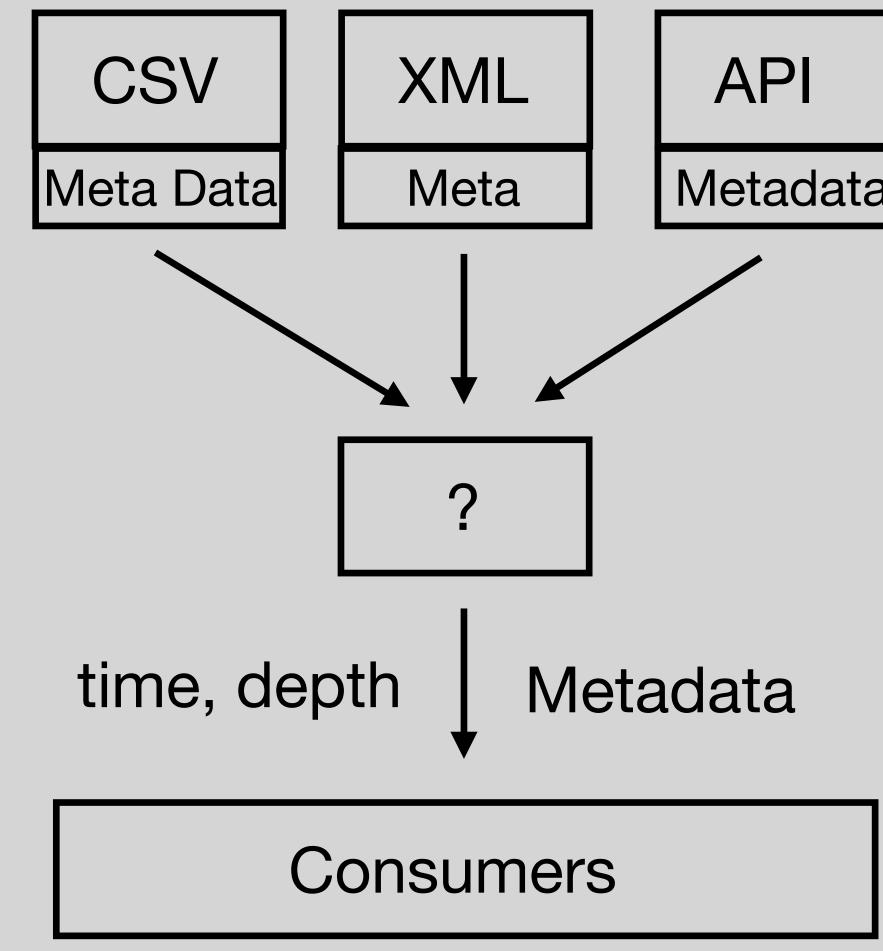
- 1. Agencies collect, maintain and host data
 - Only share data when ready / QC'ed
 - Align with data standards as much as possible
- 2. Share data: Work with WDI support team to connect to cloud based CKAN
- 3. Integrate data: WDI support team help build transformations
- 3. Public access to data: Data available to build tools, analytics, or download and use through web interface

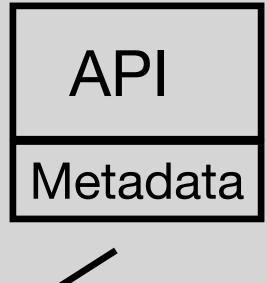


NM Water Data Pipeline Water Data Workshop

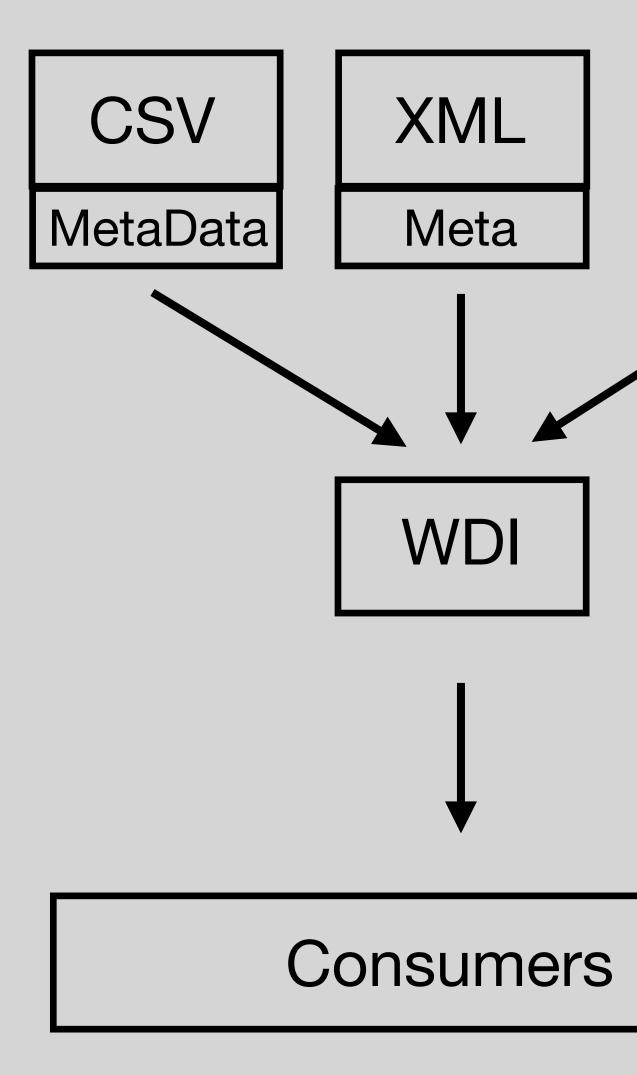
Jake Ross 4/28/20

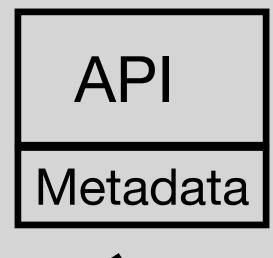
The Problem



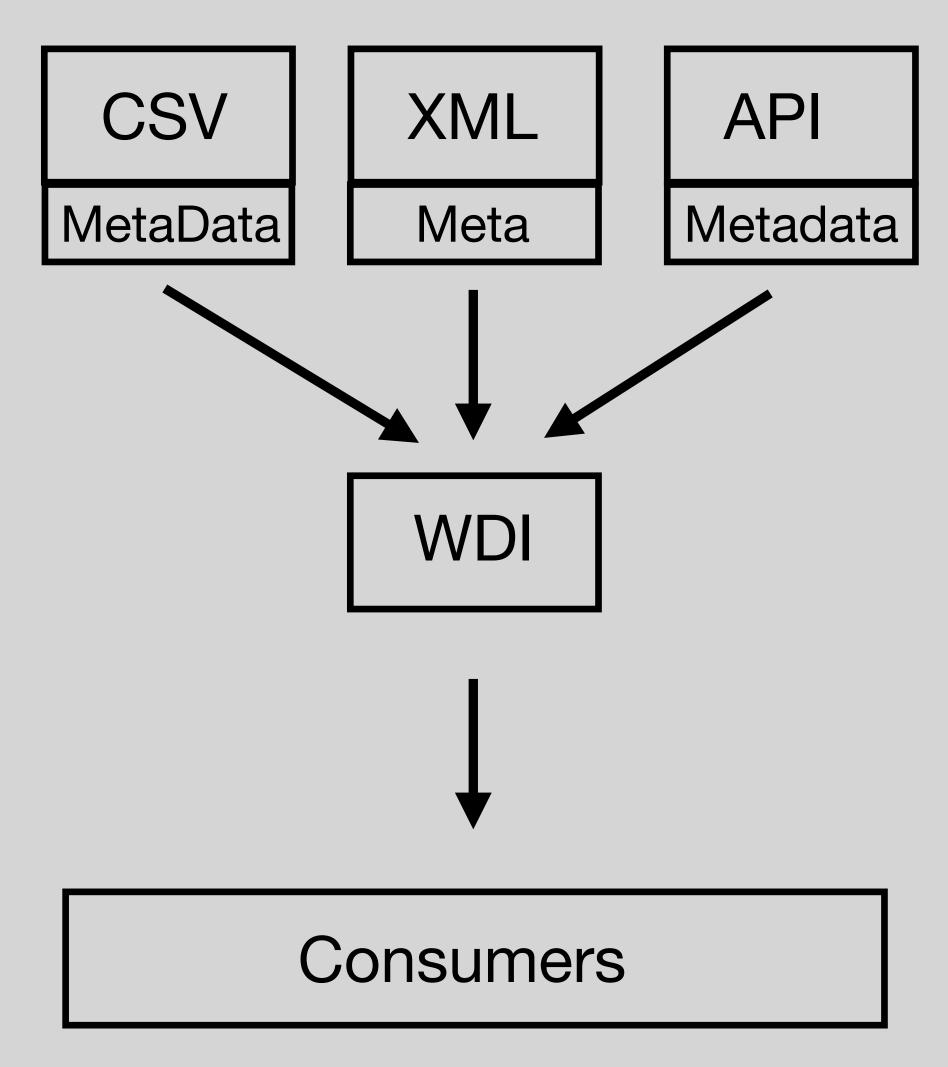



A Solution



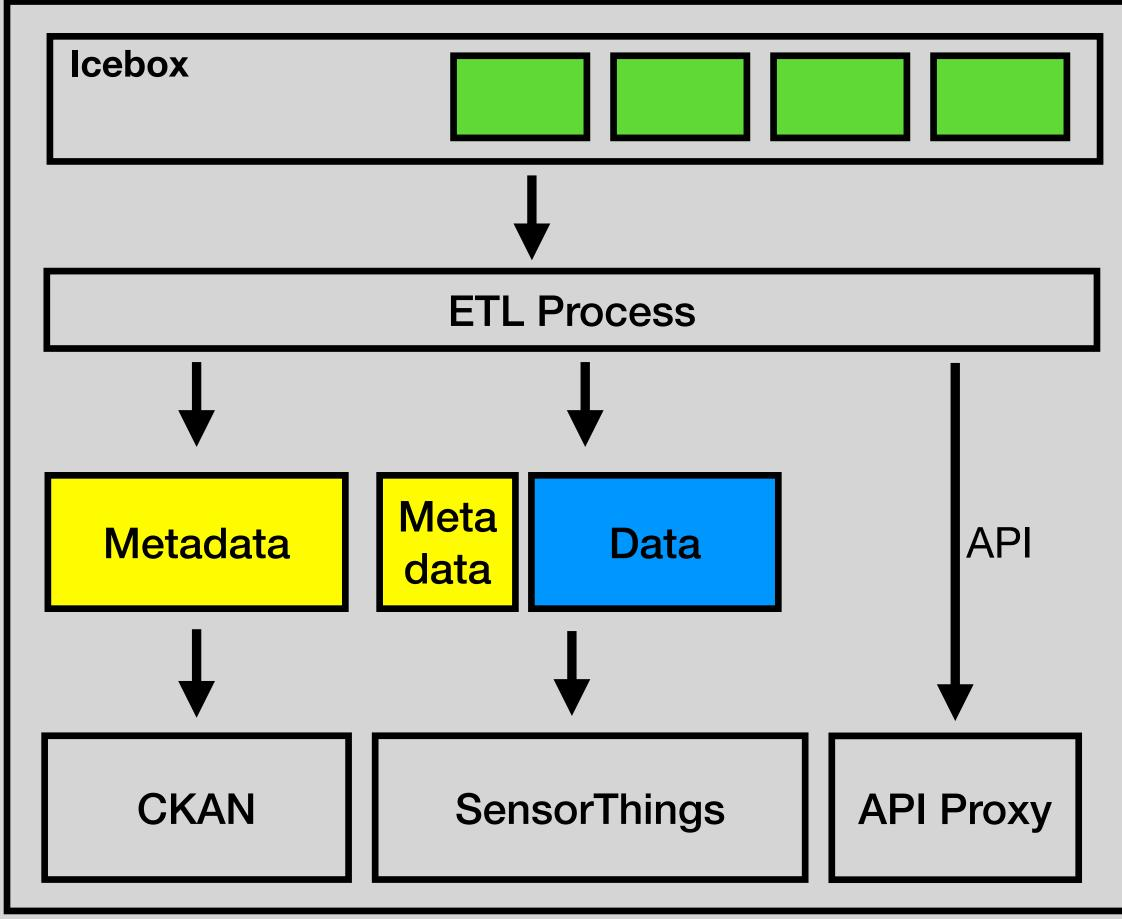


A Solution



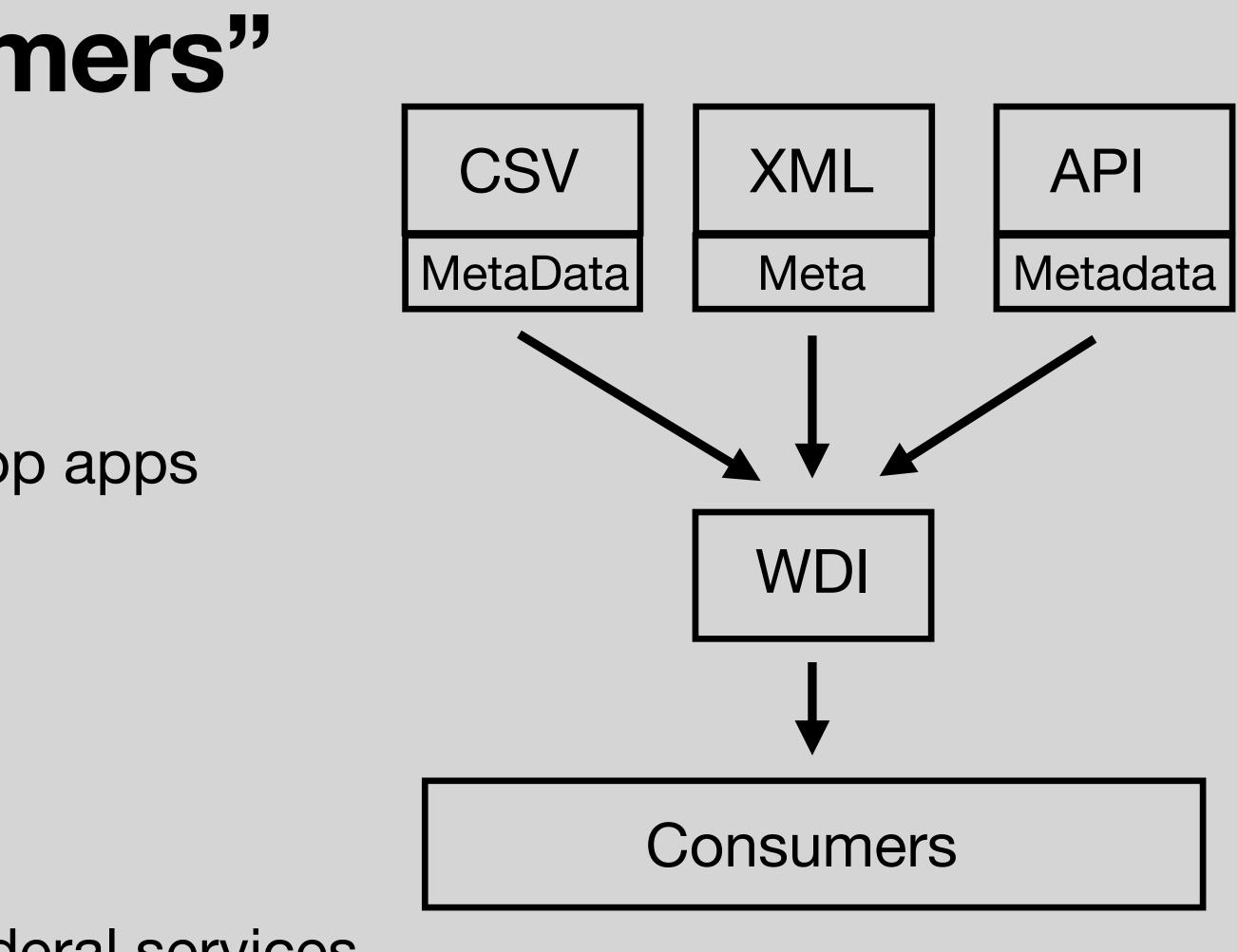


WDI



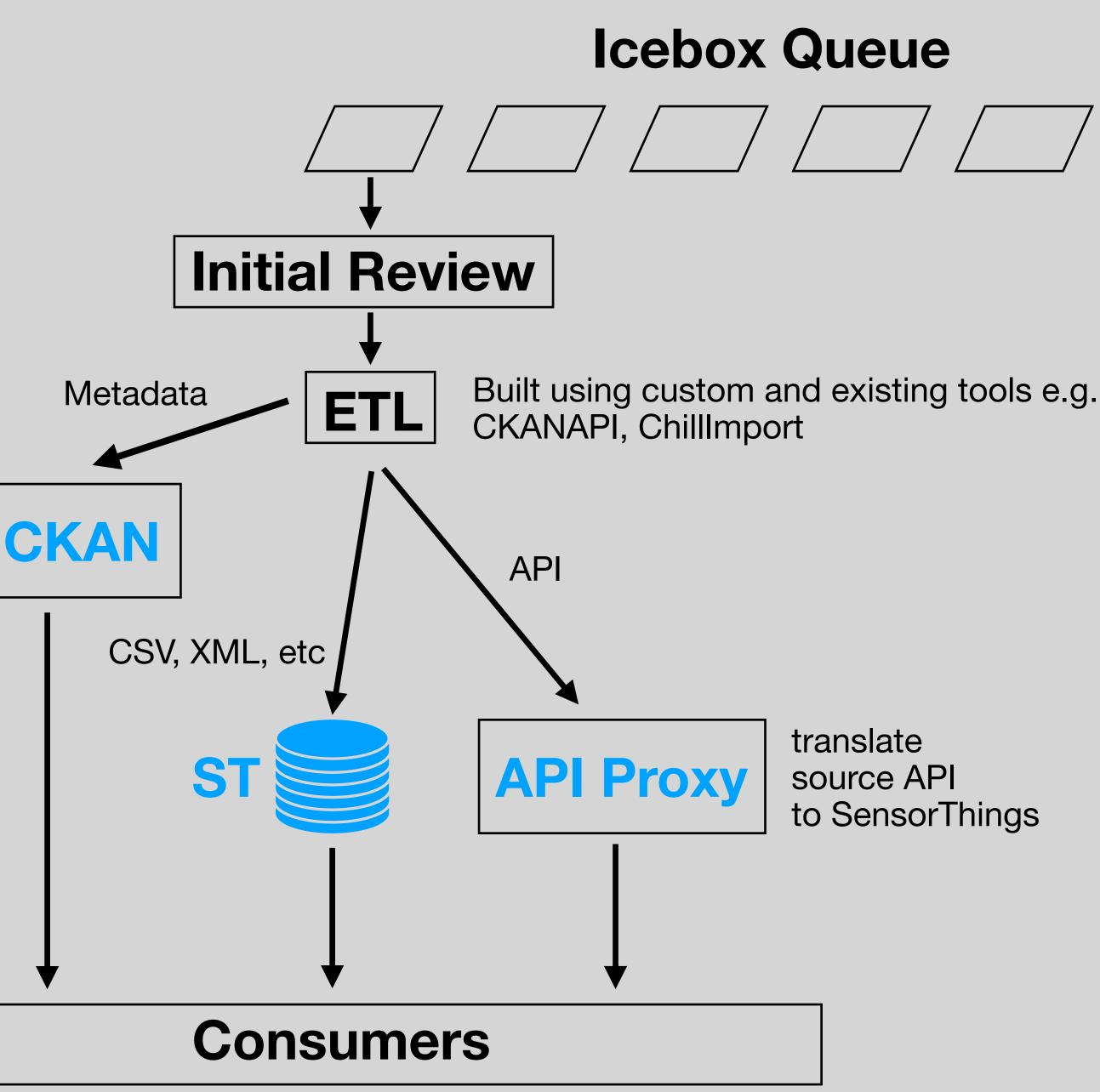
Who are the "Consumers"

- Applications
 - Web applications, custom desktop apps
- Users
 - Scripts, Browser
- Other APIs
 - Integration with Regional and Federal services



WDI Process Inside the Icebox

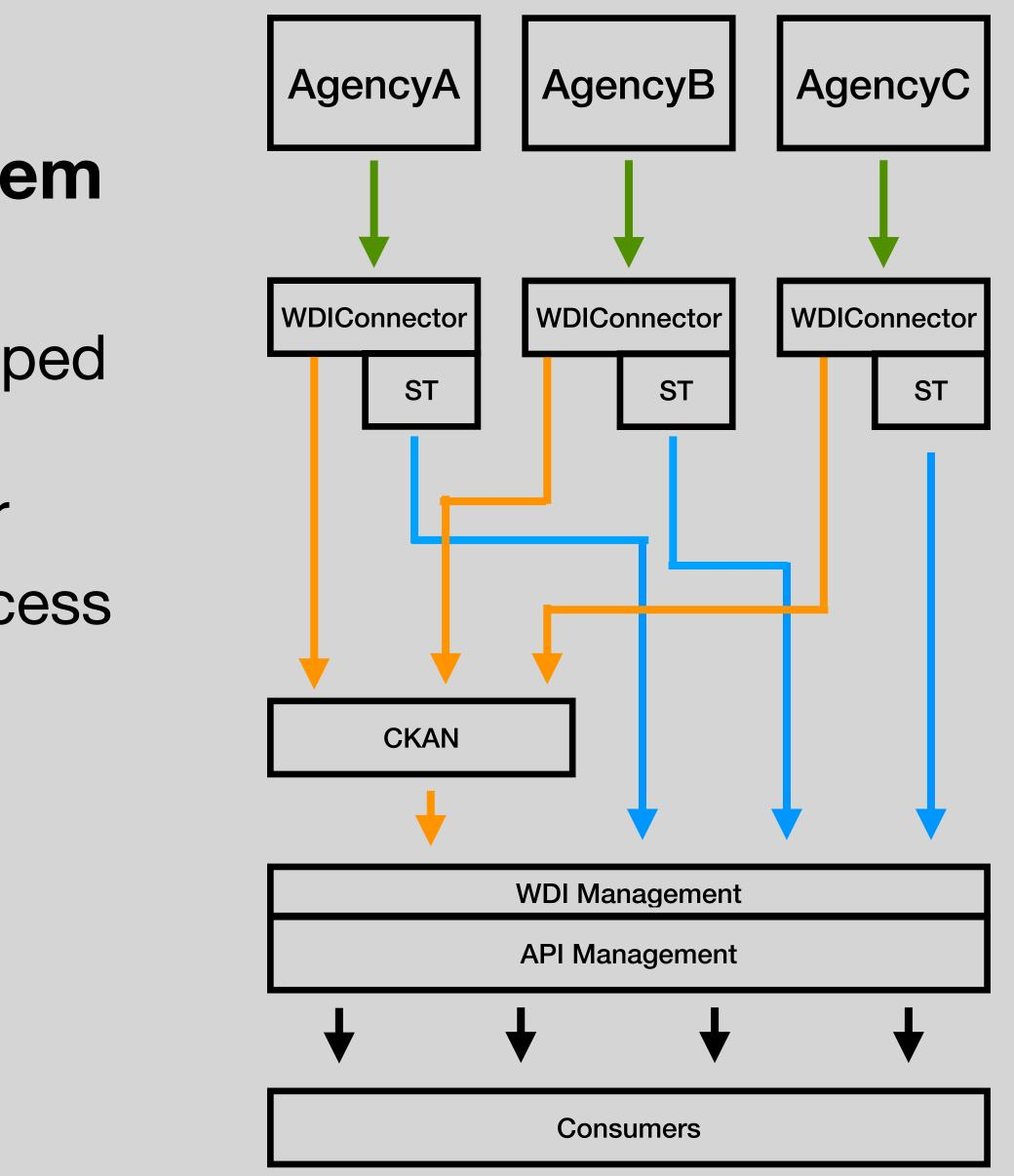
- Initial Reviewcompliant? complete? applicable? services? Manual and automated QC tools
- ETL
- Serve Services provide data and metadata to users in an easily consumable standardized format
- Serve





Phase Two Move to a more federated system

- Adapt tools and procedures developed in Phase One
- Each agency has an WDIConnecter
 - used to manage upload/ETL process
 - adds metadata to CKAN
 - adds data to a ST instance
- No need to use API proxying
 - Standardization happens at ETL stage
- Thin WDI management layer



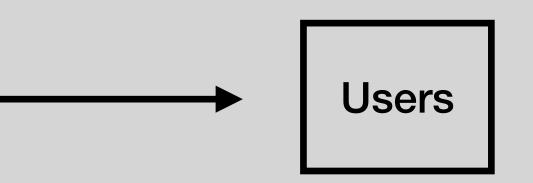
Questions?

The Problem and a solution

 Problem: Share water data and metadata efficiently to the public and researchers




- Solution: Common Data Standard + CKAN + SensorThings API How will my data be added to WDA?
- What is the process for different data scenarios?

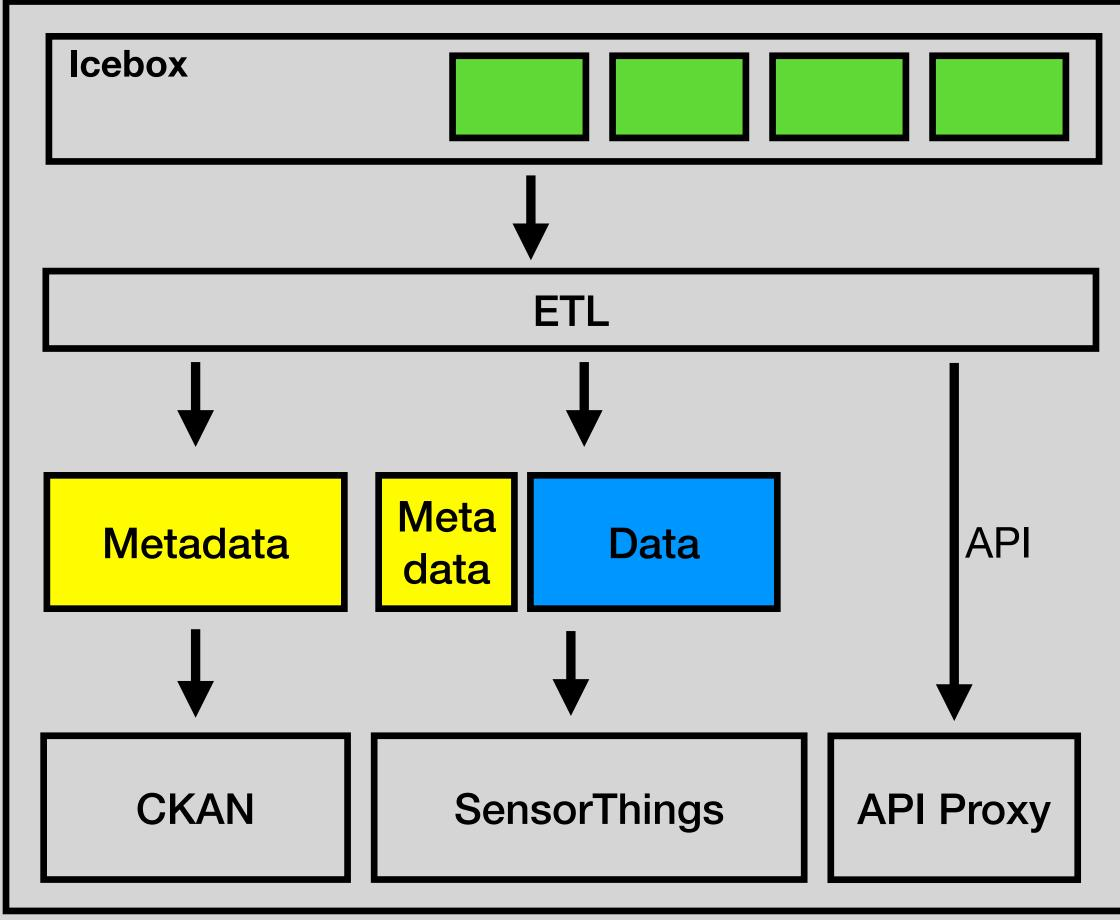


Terms

- WDA Water Data Act. This project
- CKAN Comprehensive Knowledge Archive Network. The data catalog and metadata store for this project
- CKAN "Icebox" Data staging area. Submitted datasets are stored here before being made public.
- ETL. Extract, Transform, Load. The process of translating and importing a dataset.
- API Application Programming Interface, aka simple way for applications to talk to a database via the internet.
- ST API or STA. SensorThings API, an open source specification for serving location based time series data.
- API Proxy On the fly translation of an agencies existing API to SensorThings formatted API.



WDI



Your Data formats: CSV, XLS, XML, JSON, database dumps, API, etc.

- You have location based time series data
 - that you what to periodically add to WDA
 - or you have a public API
- Data is compliant with the Common Data Standard

- Data (including metadata) is submitted to WDA by a registered user
- Data is now in CKAN Icebox and WDA takes over...

Data Scenarios

For all scenarios metadata is extracted and added to CKAN

- Text files; csv, xml, txt, etc...
 - Added to SensorThings
- API
 - API Proxied. On-the-fly translation to SensorThings.
 - standardized)

Served as is. Integration happens at application layer (non-ideal if API is not

Potential Data Submission Process

- User registration
 - accounts at NM Water Data CKAN website.
- Web form
 - built custom or...
 - built on top of /adapted from CKAN submission tools

person or persons responsible for uploading data need to register for user